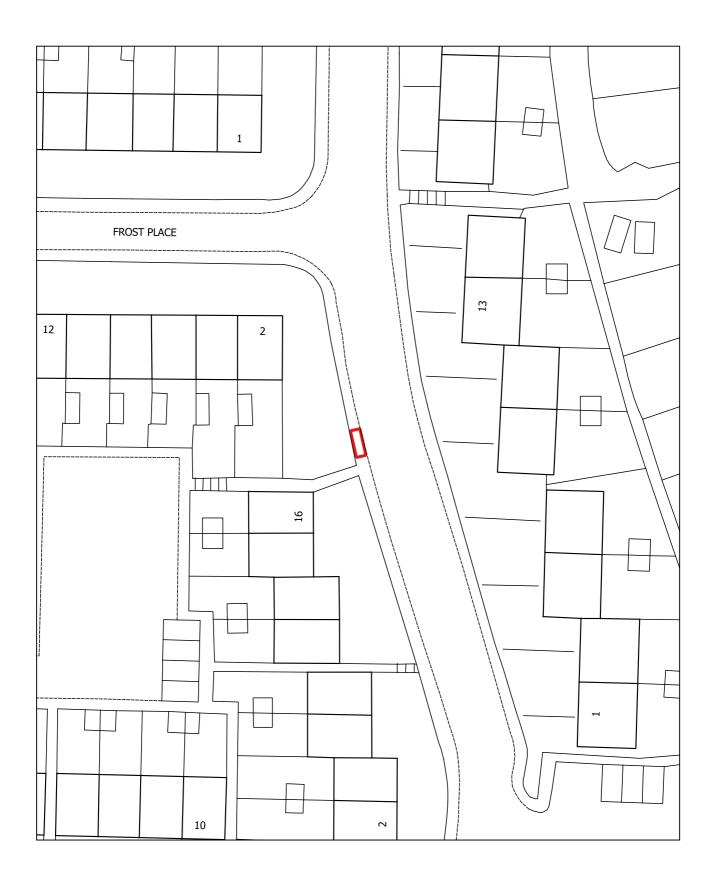
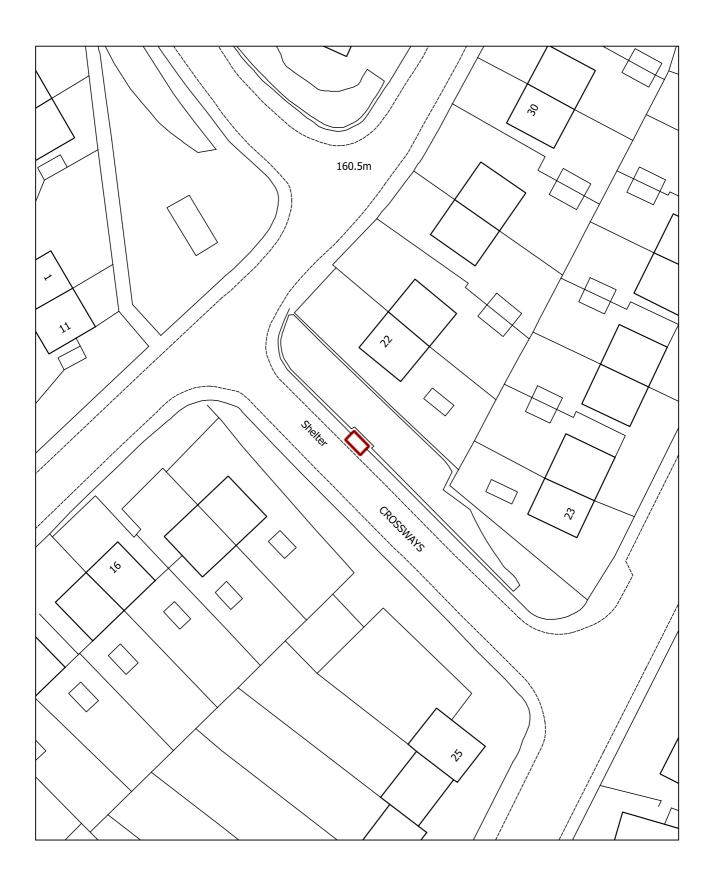


OS Products: © 100025372, 2015. MasterMap™, 1:10000, 1:25000, 1:50000, 1:250000, Image Layers: © 2006 produced by COWI A/S for the Welsh Assembly Government's Department for Environment, Planning and Countryside.

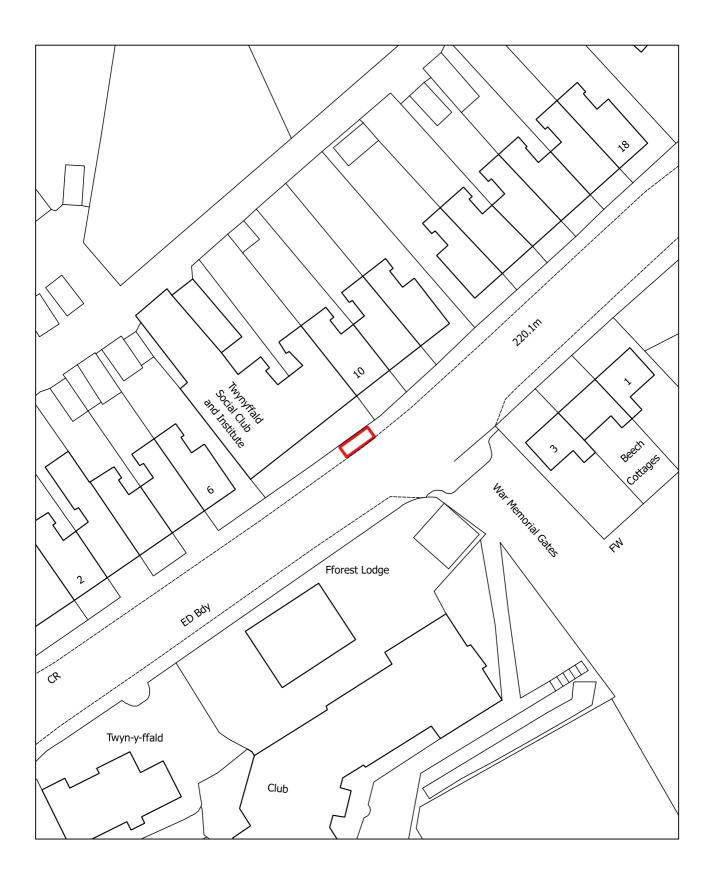
© GeoInformation Group 1948, 2001, 2004-5,
© The Standing Conference on Regional Policy in South Wales (1991),
© BlomPictometry 2008.



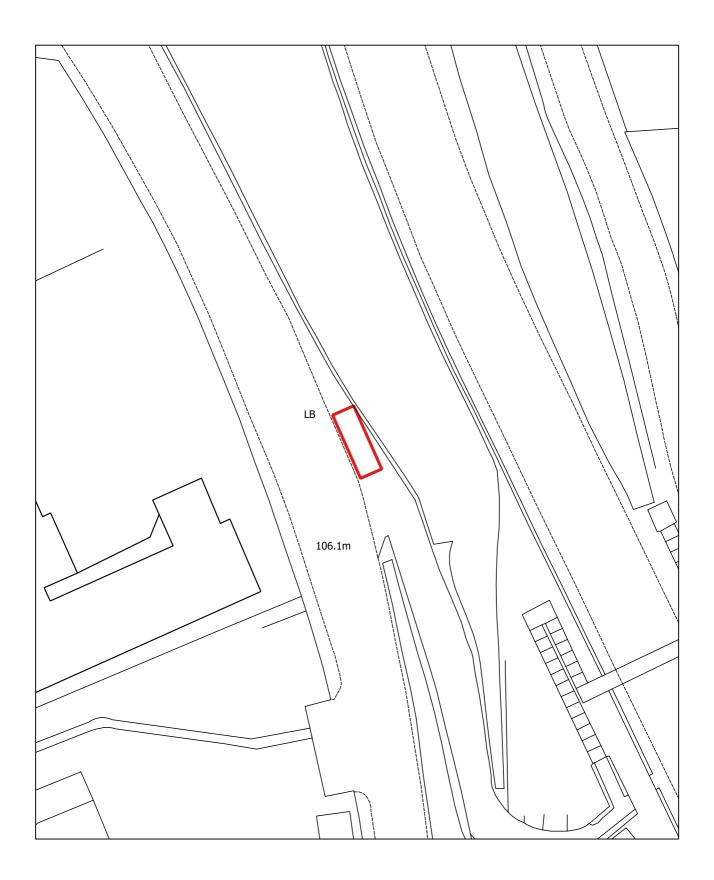
OS Products: © 100025372, 2015. MasterMap™, 1:10000, 1:25000, 1:50000, 1:250000, Image Layers: © 2006 produced by COWI A/S for the Welsh Assembly Government's Department for Environment, Planning and Countryside. © GeoInformation Group 1948, 2001, 2004-5, © The Standing Conference on Regional Policy in South Wales (1991), © BlomPictometry 2008.



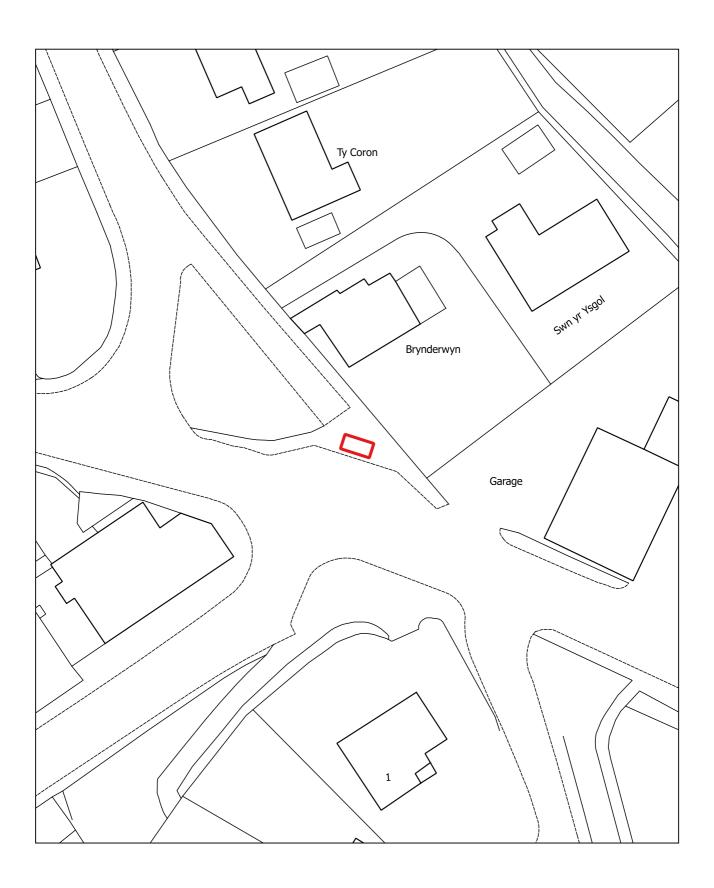
OS Products: © 100025372, 2015. MasterMap™, 1:10000, 1:25000, 1:50000, 1:250000, Image Layers: © 2006 produced by COWI A/S for the Welsh Assembly Government's Department for Environment, Planning and Countryside. © GeoInformation Group 1948, 2001, 2004-5, © The Standing Conference on Regional Policy in South Wales (1991), © BlomPictometry 2008.



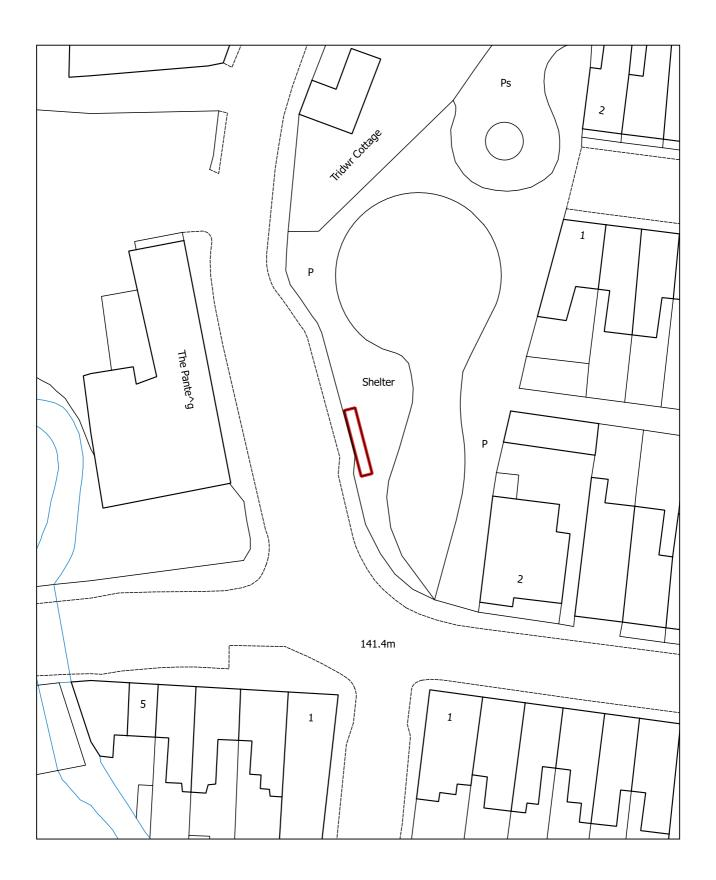
OS Products: © 100025372, 2015. MasterMap™, 1:10000, 1:25000, 1:50000, 1:250000, Image Layers: © 2006 produced by COWI A/S for the Welsh Assembly Government's Department for Environment, Planning and Countryside. © GeoInformation Group 1948, 2001, 2004-5, © The Standing Conference on Regional Policy in South Wales (1991), © BlomPictometry 2008.



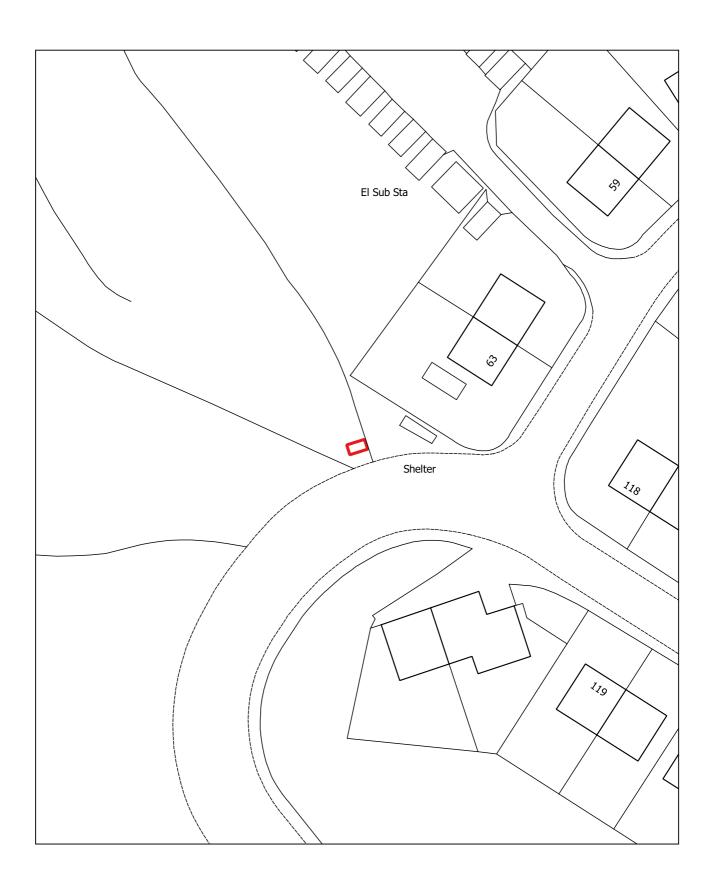
OS Products: © 100025372, 2015. MasterMap™, 1:10000, 1:25000, 1:50000, 1:250000, Image Layers: © 2006 produced by COWI A/S for the Welsh Assembly Government's Department for Environment, Planning and Countryside. © GeoInformation Group 1948, 2001, 2004-5, © The Standing Conference on Regional Policy in South Wales (1991), © BlomPictometry 2008.



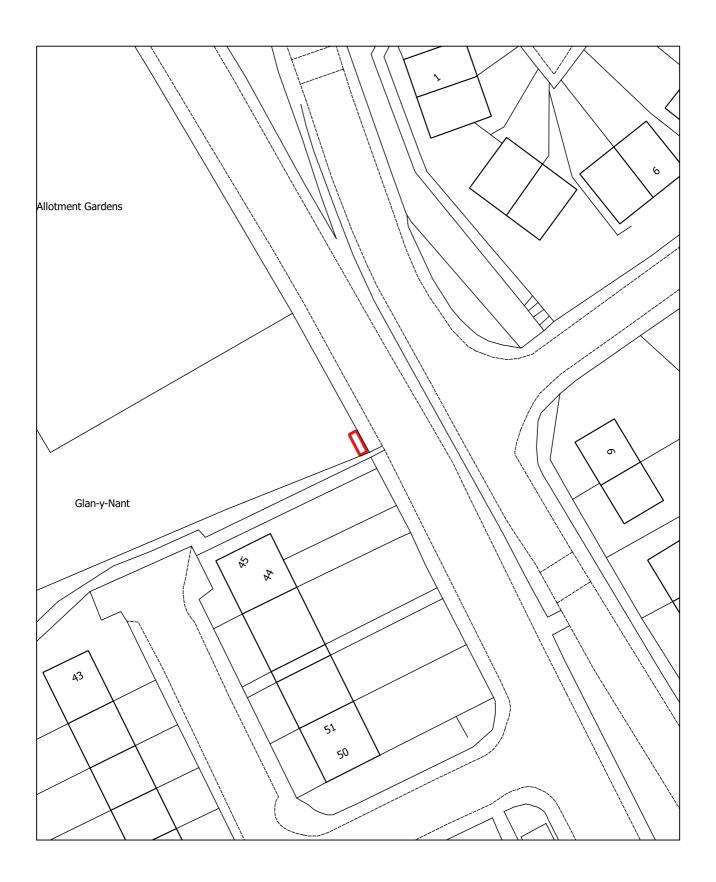
OS Products: © 100025372, 2015. MasterMap™, 1:10000, 1:25000, 1:50000, 1:250000, Image Layers: © 2006 produced by COWI A/S for the Welsh Assembly Government's Department for Environment, Planning and Countryside. © GeoInformation Group 1948, 2001, 2004-5, © The Standing Conference on Regional Policy in South Wales (1991), © BlomPictometry 2008.



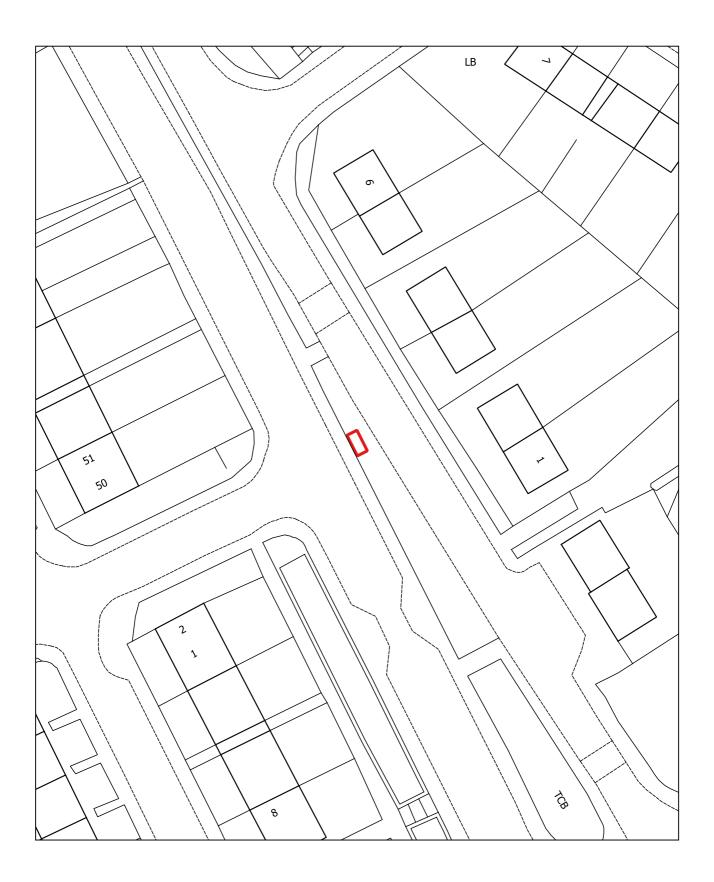
OS Products: © 100025372, 2015. MasterMap™, 1:10000, 1:25000, 1:50000, 1:250000, Image Layers: © 2006 produced by COWI A/S for the Welsh Assembly Government's Department for Environment, Planning and Countryside. © GeoInformation Group 1948, 2001, 2004-5, © The Standing Conference on Regional Policy in South Wales (1991), © BlomPictometry 2008.



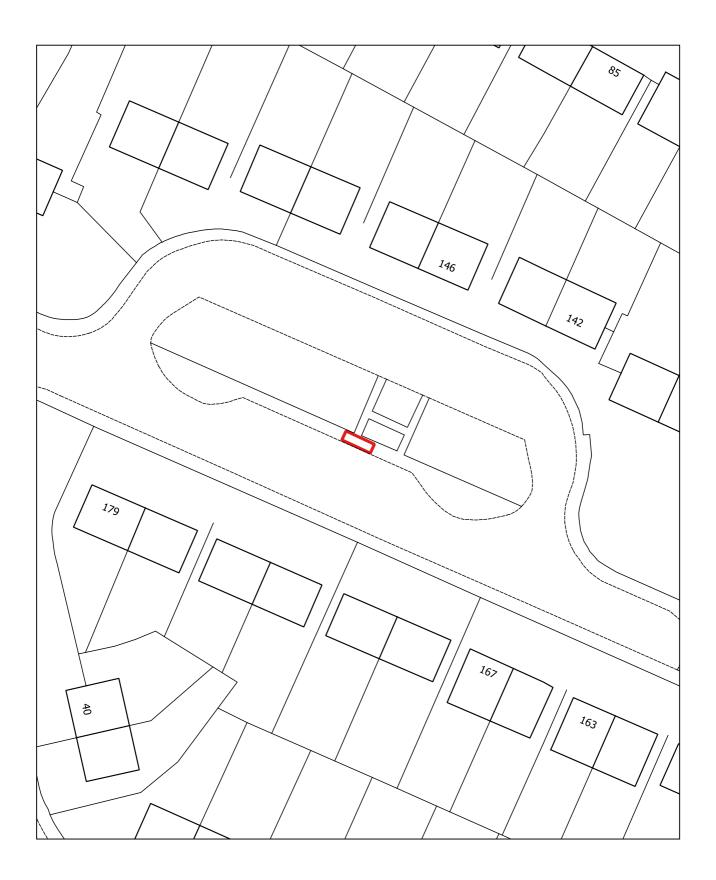
OS Products: © 100025372, 2015. MasterMap™, 1:10000, 1:25000, 1:50000, 1:250000, Image Layers: © 2006 produced by COWI A/S for the Welsh Assembly Government's Department for Environment, Planning and Countryside. © GeoInformation Group 1948, 2001, 2004-5, © The Standing Conference on Regional Policy in South Wales (1991), © BlomPictometry 2008.



OS Products: © 100025372, 2015. MasterMap™, 1:10000, 1:25000, 1:50000, 1:250000, Image Layers: © 2006 produced by COWI A/S for the Welsh Assembly Government's Department for Environment, Planning and Countryside. © GeoInformation Group 1948, 2001, 2004-5, © The Standing Conference on Regional Policy in South Wales (1991), © BlomPictometry 2008.



OS Products: © 100025372, 2015. MasterMap™, 1:10000, 1:25000, 1:50000, 1:250000, Image Layers: © 2006 produced by COWI A/S for the Welsh Assembly Government's Department for Environment, Planning and Countryside. © GeoInformation Group 1948, 2001, 2004-5, © The Standing Conference on Regional Policy in South Wales (1991), © BlomPictometry 2008.



OS Products: © 100025372, 2015. MasterMap™, 1:10000, 1:25000, 1:50000, 1:250000, Image Layers: © 2006 produced by COWI A/S for the Welsh Assembly Government's Department for Environment, Planning and Countryside. © GeoInformation Group 1948, 2001, 2004-5, © The Standing Conference on Regional Policy in South Wales (1991), © BlomPictometry 2008.